East Link Monthly Project Update


Bellevue City Council March 30, 2015

Tonight's Agenda

- How we got here
 - General East Link History
- What's changed since signing the original Memorandum of Understanding (MOU)
 - Rail alignment through Bellevue
 - OMSF
- Amending the MOU

It all started......

neighborhoods while also being sensitive to neighborhood and quality of life. 4. Provide ample opportunity for meaningful public involvement by residents, neighborhood groups, business leaders, and other informal and formal stakeholders. Members of the community should have opportunities throughout the HCT planning and implementation process to help shape the ultimate configuration of an HCT system in Bellevue and throughout the Eastside. 5. Be consistent with regional and local land use and transportation plans1. Bellevue continues to play a critical role in local and regional planning that affects all aspects of our community-ensuring adherence to these efforts assists in incremental achievement of the City's land use and transportation Visions. Metropolitan Transportation Plan (Destination 2030) adopted by the Puget Sound Regional Council in 2020 and Vision 2020; (2) Sound Transit's 1996 Long-Range Vision; (3) Believue's Comprehensive Plan; and (4) Believue's Regional Transportation Vision



Light Rail Best Practices June 2008



TABLE OF CONTENTS

EXECUTIVE SUMMARY

I. INTRODUCTION

Committee Charge
Roles and Responsibilities

II. PROJECT METHODOLOGY

Issues Formulation and Topics Development Best Practices Research Memos Case Study City Tours Public Input Opportunities

III. LIGHT RAIL BEST PRACTICES CATALOG

Organization of the Best Practices

Guiding Principles.... Topics

Community and Neighborhoods Community Involvement

Connecting People to Light Rail Land Use

Street Design and Operations
Elevated, At-Grade, and Tunnel
Property Values
Station Security
Construction Impacts and Mitigation

IV. NEXT STEPS

APPENDICES (available on enclosed CD)...

- A. Public Involvement Report
- B. Project Resources
- C. Best Practices Research Memos
- D. Case Study Cities Memo

FINAL COMMITTEE REPORT JUNE 17, 2008



LIGHT RAIL BEST PRACTICES PROJECT TEAM

COMMITTEE MEMBERS

Jennifer Robertson, Co-chair, Planning Commission Joel Glass, Co-chair, Transportation Commission Douglas Mathews; Planning Commission Lise Northey, Transportation Commission John Rogers; Environmental Services Commission Francois Larrivee; Environmental Services Commission Francois Larrivee; Environmental Services Commission

Faith Roland; Parks and Community Services Board David Karle; Parks and Community Services Board Claudia Balducci; City Council liaison; City Council member

Dr. Don Davidson; alternate City Council liaison; City Council member

CITY OF BELLEVUE STAFF

Goran Sparman, Transportation Director Bernard van de Kamp, Regional Projects Manager Maria Koengeter, Senior Planner Tresa Berg, Public Involvement Manager Erikka Hildonen, Administrative Assistant

Matt Terry, Planning & Community Development Director Dan Stroh, Planning Director Paul Inghram, Comprehensive Planning Manager Mike Kattermann, Senior Planner

Janet Lewine, Associate Planner Radhika Nair, Assistant Planner Jeanie Christensen, Planning Assistant


CONSULTANTS

David Evans and Associates, Inc. Norton Arnold & Co.

BELLEVUE LIGHT RAIL BEST PRACTICES

FINAL COMMITTEE REP JUNE 17.






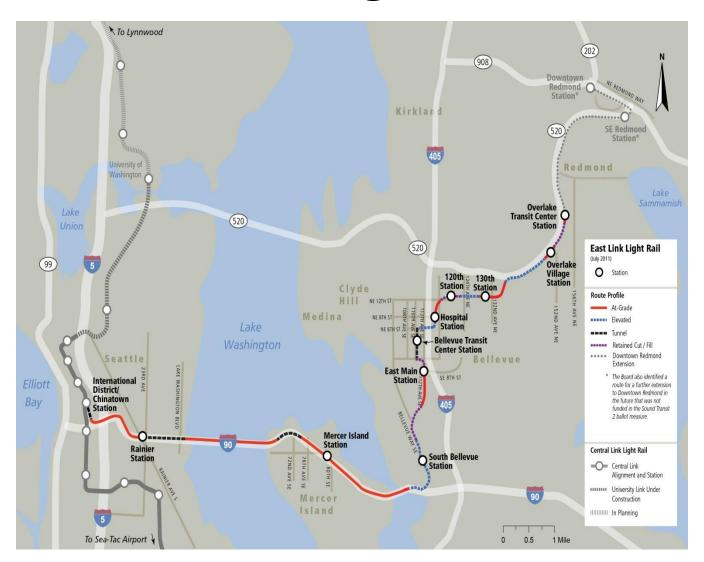


Memorandum of Understanding

- Sound Transit and City of Bellevue entered in to MOU
- November 2011



MOU Alignment



Cost Savings Study April 2012

East Link Light Rail



What is the Cost-Savings Decision Making Process?

Memorandum of Understanding (MOU)

November 2011

The MOU identifies Sound Transit and the City of Bellevue's committment to work together to manage the project's scope, schedule and budget.

Collaborative Design Process

Farly 2012

The City and Sound Transit are working together to meet the MOU goal of reducing the City's financial contribution for a downtown light rail tunnel by up to \$60 million.

Cost-Savings Study

Early 201

Sound Transit and the City of Bellevue developed ideas to reduce East Link costs within the City of Bellevue and convened a peer review panel to identify the most promising ideas.



Ongoing Community Outreach and Stakeholder Briefings

What's Next?

Sound Transit and the City of Bellevue will weigh public feedback from open houses, stakeholder briefings and public comment as they refine the cost-savings concepts. All comments will be compiled and shared with the Sound Transit Board and Bellevue City Council. In June, cost-savings ideas will be identified for incorporation into value engineering and further development. As the project moves forward, there will be ongoing community engagement.

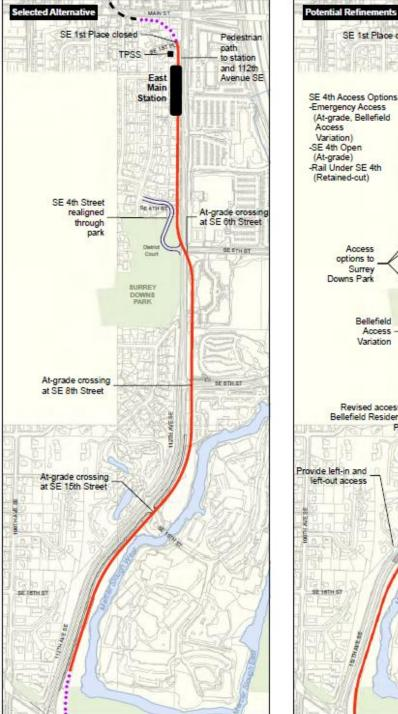
East Link Light Rail

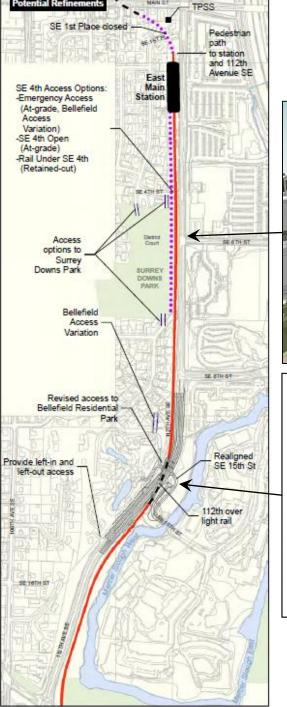


Cost-Savings Ideas Evaluation Criteria

- Potential for cost-savings
- · Light rail operations: speed, reliability
- Light rail access & ridership
- · Traffic mobility
- Potential noise impacts & mitigation (during operations)
- Visual appearance
- Other potential environmental elements: property acquisition, parks, wetlands, historic resources, vibration
- · Potential for schedule risk







112th Avenue SE Options





Selected Alternative and Optimized Selected Alternative Station NE 8TH ST Braven Meydenbauer Coast Center Hotel Bellevue Transit Center Lincoln City Hall Center Bellevue Underground **Transit** station Center NE 4TH ST Station POCKET 405 NE 2ND ST

Hospital Station Potential Refinements NE 8TH ST The Bravern Coast Meydenbauer Center Bellevue Transit NE 6TH ST Center At-grade Lincoln Transit station Center Center Station City Hall NE 4TH ST Revised I-405 crossing south of NE 6th Street 405 POCKET NE 2ND ST MAIN ST

Downtown Station Options



MOU Alignment
Downtown Station in Tunnel



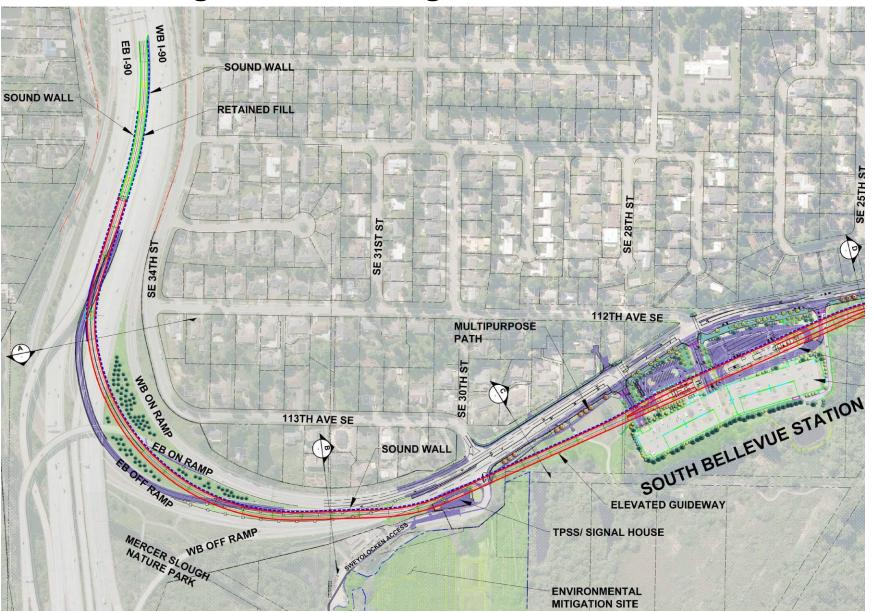
Cost Savings
Relocate Station to NE 6th Street



Cost Savings Outcome

- Resolution No. 8576, April 22, 2013
- Modified the MOU alignment
- Bellevue Way
 - Retained as described in Exhibit C of the MOU "trench in front of Winters House"
- 112th Avenue SE Road Over Rail
 - Replaced the City Requested Modification of a light rail fly-over of 112th Avenue SE in the approximate location of SE 15th with the "road over rails" option of a new 112th Avenue SE overpass and light rail crossing under the overpass at grade.
- 112th Avenue SE North of Crossover
 - Replace the City Requested Modification of a trench along the west side of 112th Avenue SE with an at grade crossing of SE 4th Street with a controlled access allowing for emergency vehicle access only on SE 4th Street and allowing for the development of an alternative access into Surrey Downs from 112th Avenue SE through Bellefield Residential Park
- Downtown Station
 - Replace the below-grade Downtown station with a Downtown station with an abovegrade station parallel to NE 6th (NE 6th Station Option).

90% Design East Link Alignment – South Bellevue

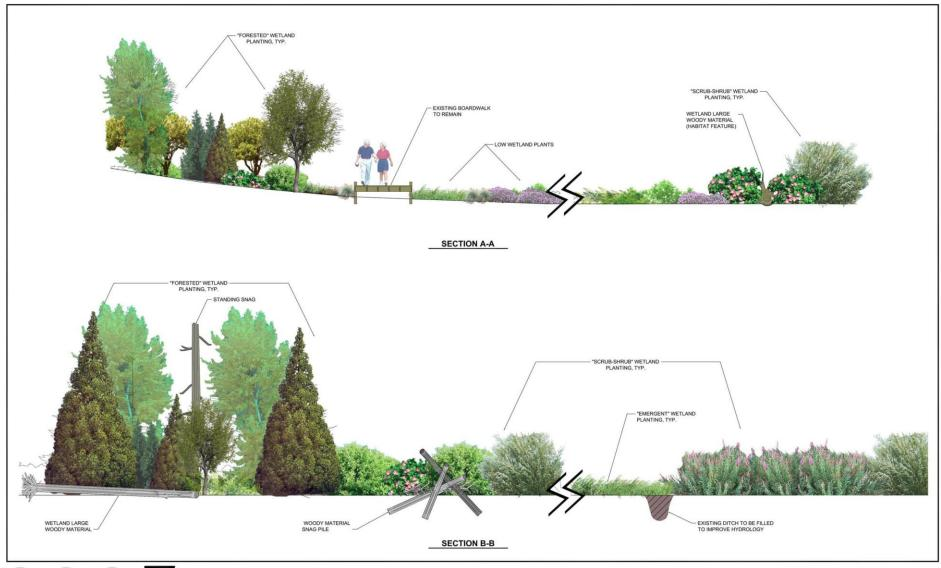


Sweyolocken Mitigation Site





Sweyolocken Mitigation Site







Sweyolocken Mitigation Site





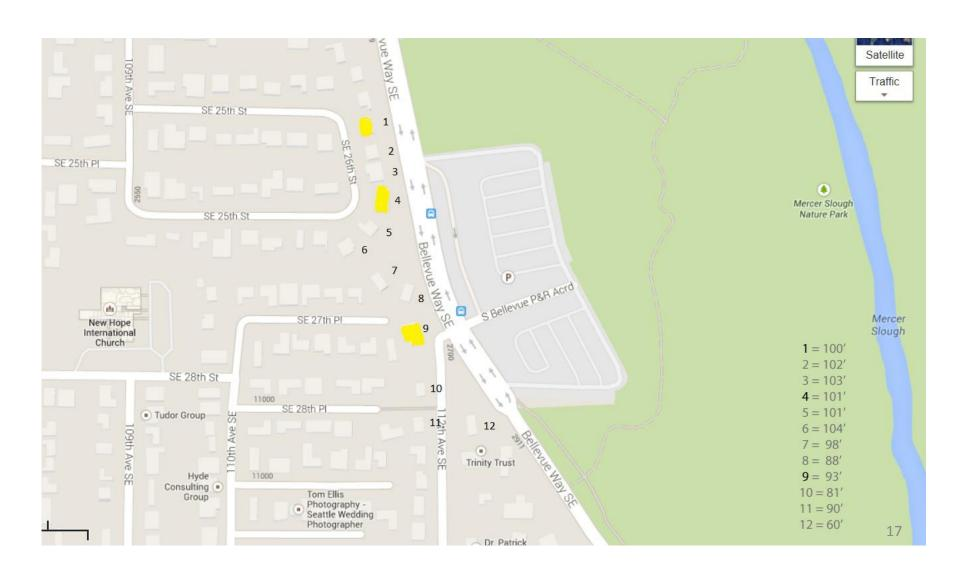


SOUTH BELLEVUE STATION - PERSPECTIVE AERIAL VIEW

EAST LINK EXTENSION



Hillside Houses View Map



View From House #1 60% Design Animation Still-Shot



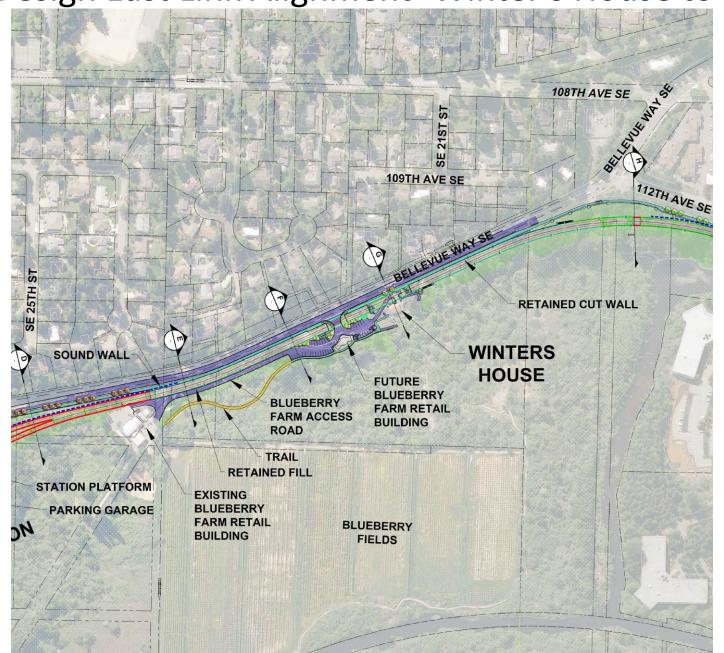
View From House #4 60% Design Animation Still-Shot

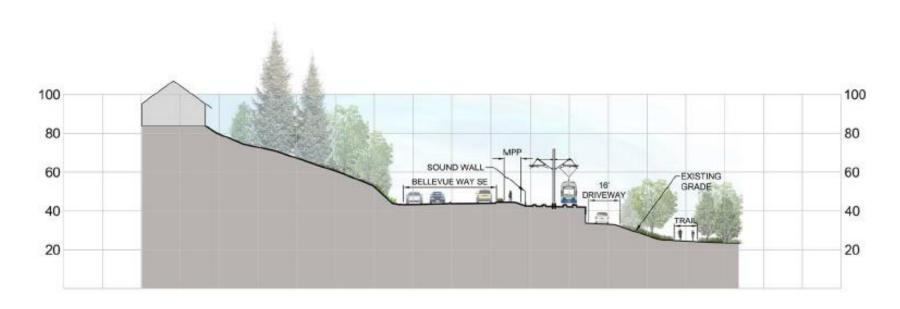


View From House #9 60% Design Animation Still-Shot



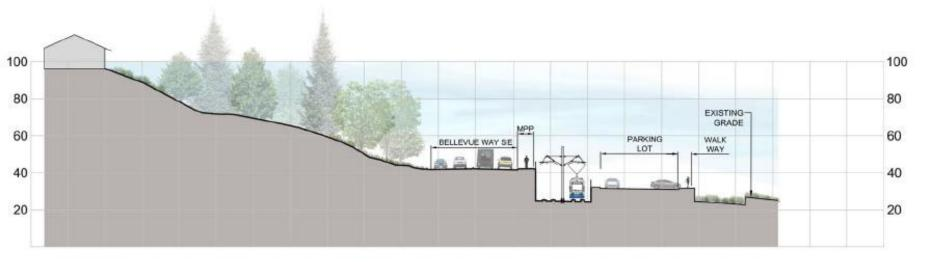
90% Design East Link Alignment -Winter's House to Wye





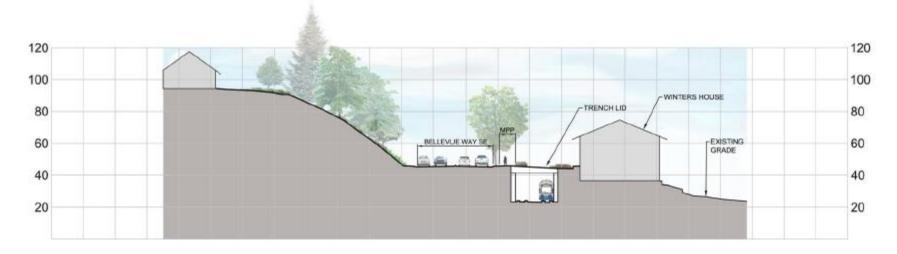


SECTION E BLUEBERRY FARM ACCESS



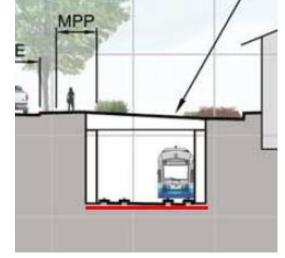
SECTION F TRENCH SOUTH OF WINTERS HOUSE





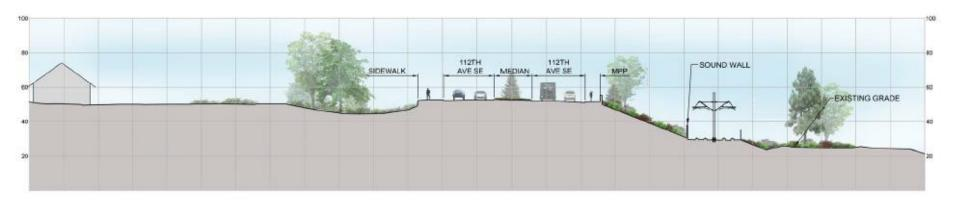
SECTION G LIDDED STRUCTURE @ WINTERS HOUSE



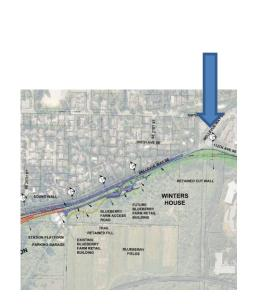


Preliminary Eng. elev.

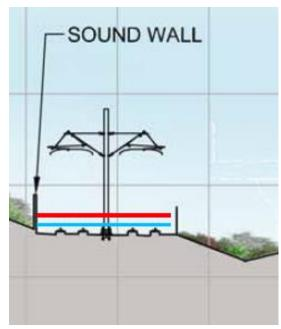
^{*} No change between 60% Design & 90% Design elevation



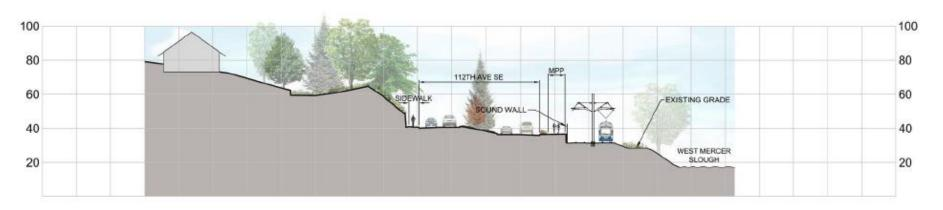
SECTION H
BELLEVUE WAY SE AND 112TH AVE SE WYE



Preliminary Eng. elev.60% Design elev.90% Design elev. shown



112th Avenue SE Cross Sections

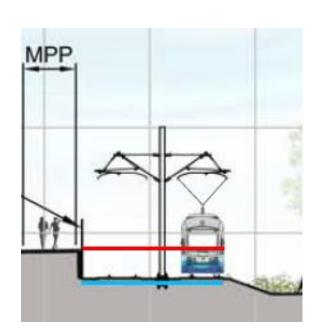


SECTION I 112TH AVE SE NORTH OF WYE

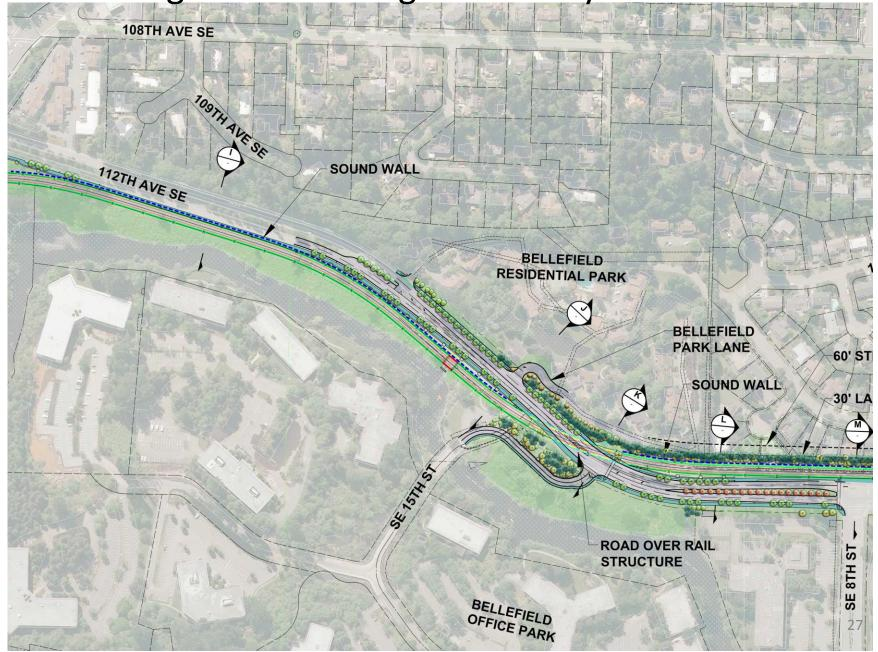


Preliminary Eng. elev.60% Design elev.

90% Design elev. shown



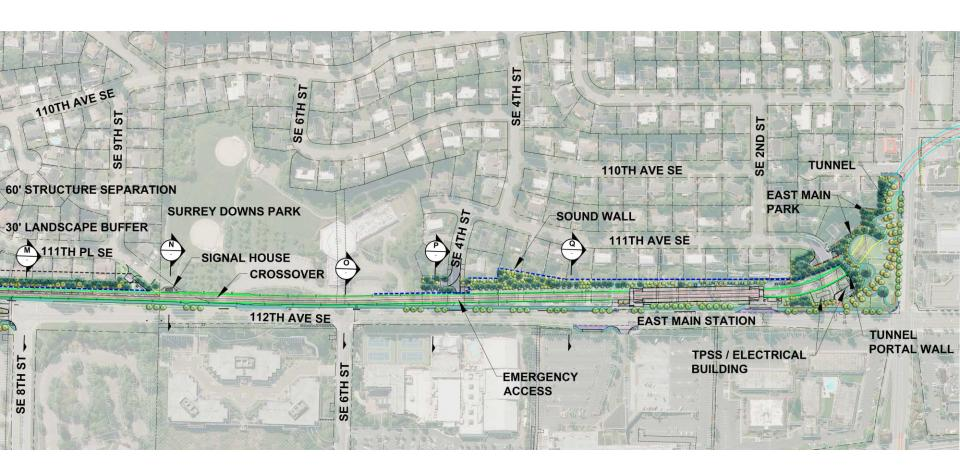
90% Design East Link Alignment –Wye to SE 8th Street



112th Avenue SE Road Over Rail



90% Design East Link Alignment SE 8th Street to Main Street



112th Avenue SE – South of Surrey Downs Park

(Just North of SE 8th looking North)



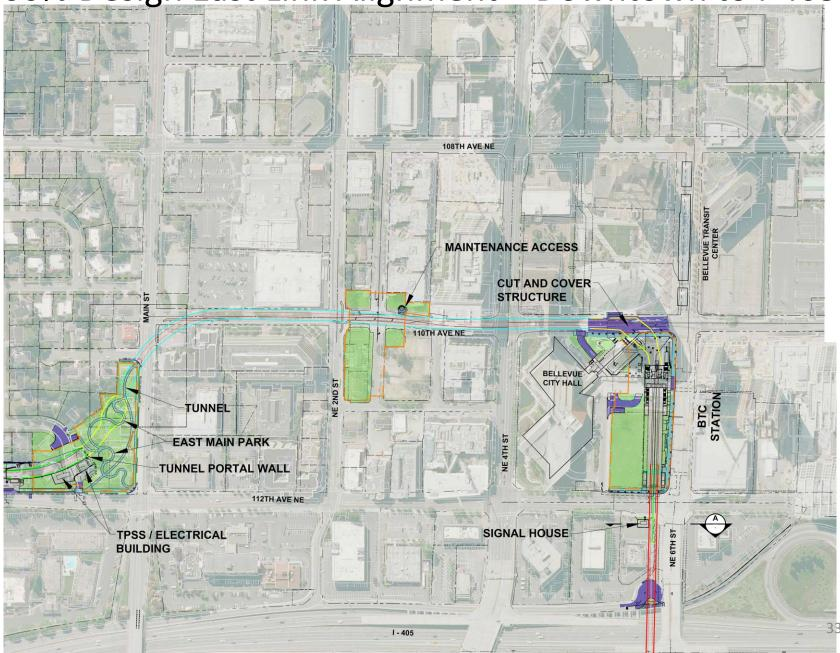
SE 4th Street Emergency Access

(Looking Northwest)



East Main Station

(Looking Northwest) 112th Avenue SE 60% Design East Link Alignment – Downtown to I-405






Bellevue Transit Center







112th & 6th SIGNAL HOUSE VIEW FROM NE 6th ST

EAST LINK EXTENSION





60% Design East Link Alignment I-405 to 120th Avenue NE

HOSPITAL STATION: STATION VIEW LOOKING NORTHWEST

EAST LINK EXTENSION





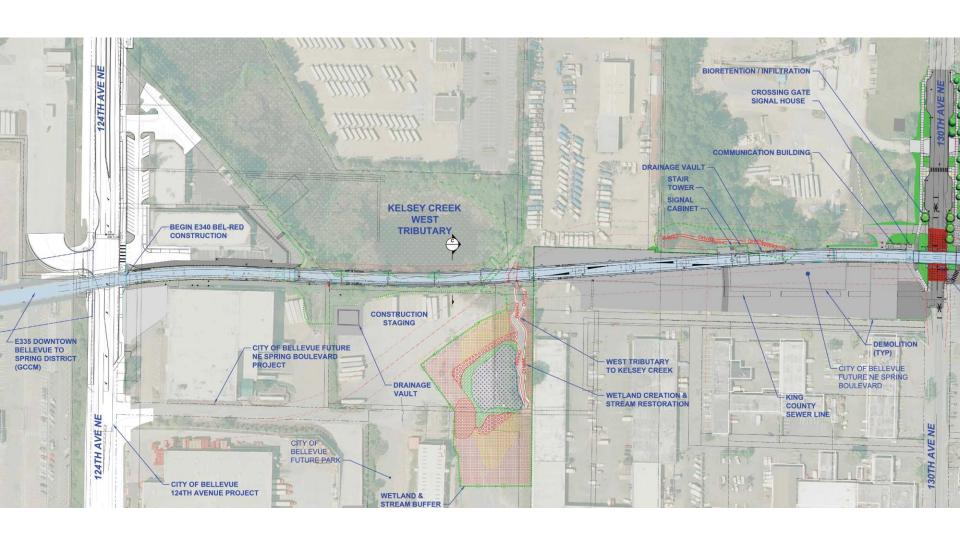
HOSPITAL STATION: NORTH ENTRANCE

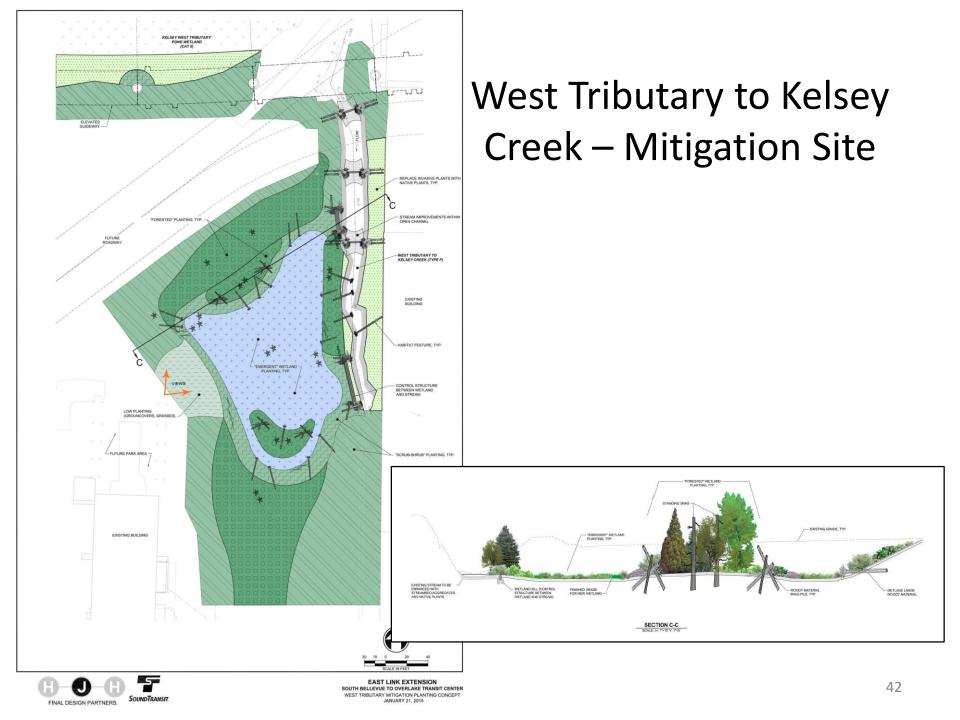
EAST LINK EXTENSION



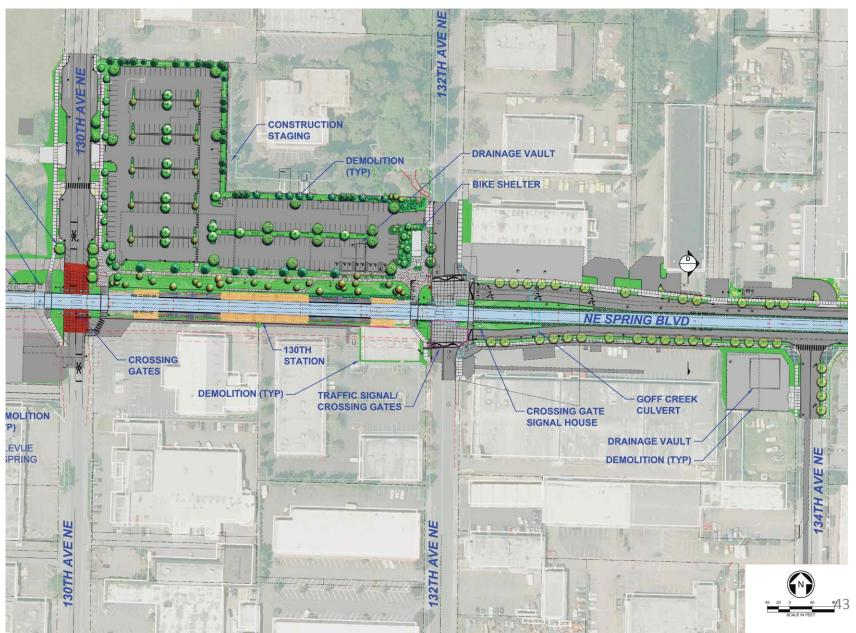


90 % Design East Link Alignment 124th Ave NE to 130th Ave SE





90% Design East Link Alignment 130th Ave NE to 134th Ave SE



East Link Alignment – 130th Ave NE to 134th Ave SE

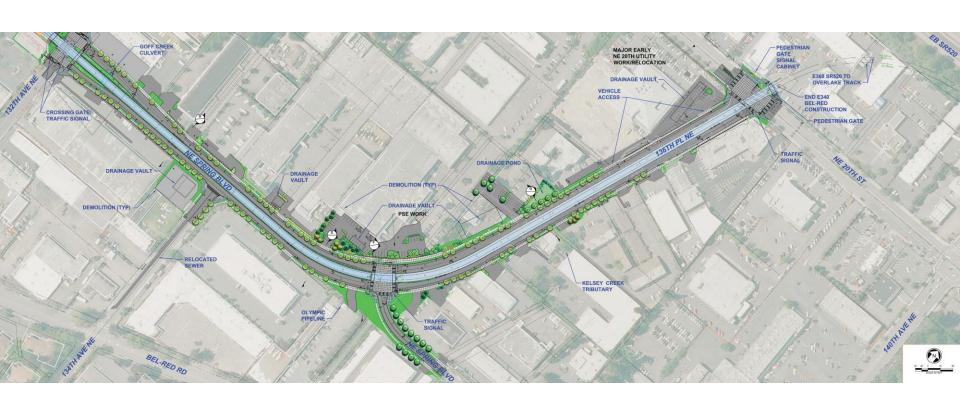
Site plan (After NE Spring Blvd. Extension)



130th Station



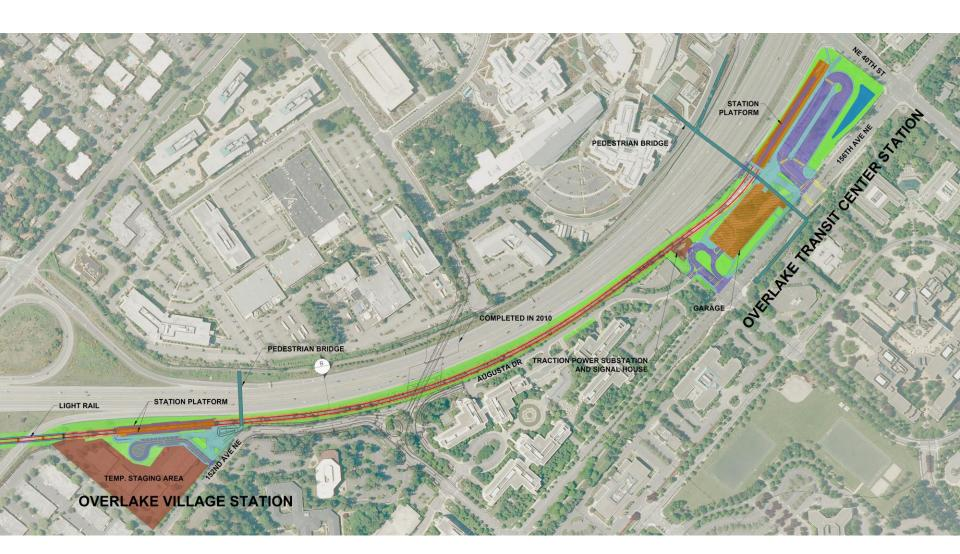
90% Design East Link Alignment 134th Avenue NE to NE 20th Street



East Link Alignment – Design Build Segment NE 20th Street to 148th Avenue NE



East Link Alignment – Design Build Segment 148th Avenue NE to Overlake Transit Center



Operations and Maintenance Satellite Facility (OMSF)

OMSF

Draft Environment Impact Statement June 2014







Sound Transit Board Selection of Preferred Site July 24, 2014



Operations and Maintenance Satellite Facility (OMSF)

Began Preliminary Engineering

Final EIS Target Complete

Design and Permitting

Construction

Operational

November 2014

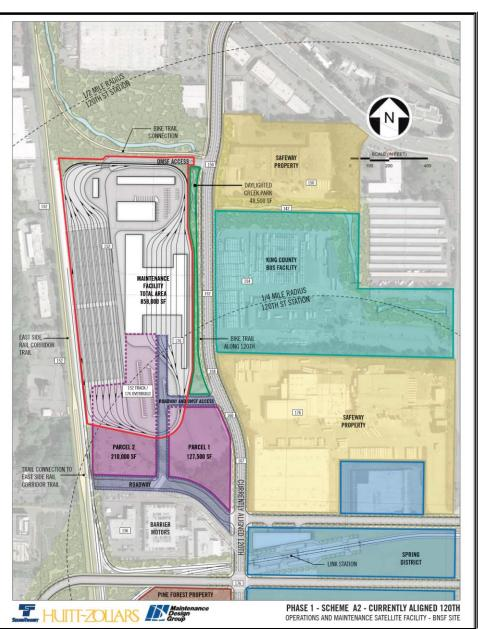
November 2015

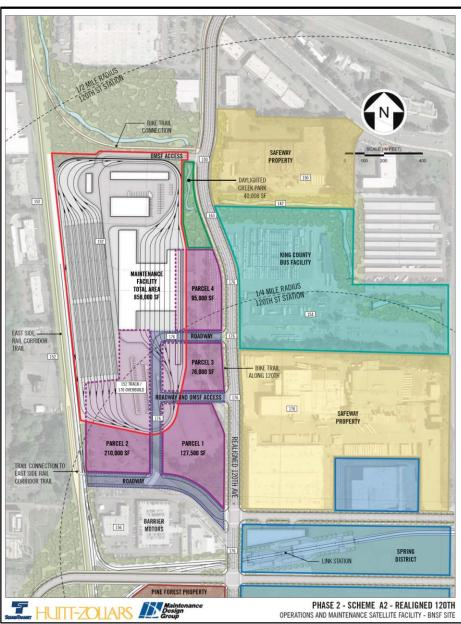
2015 - 2017

2017 - 2020

2020

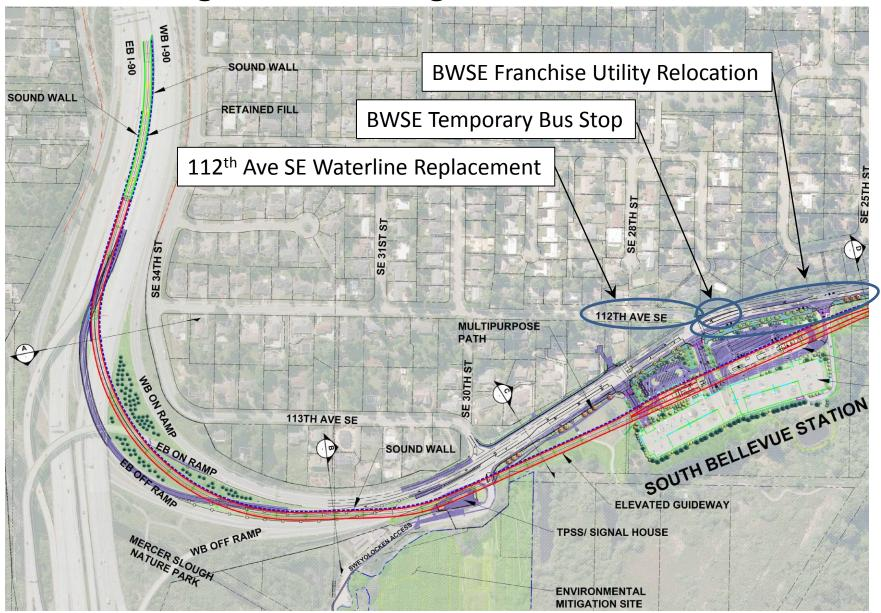
Stakeholder OMSF Options



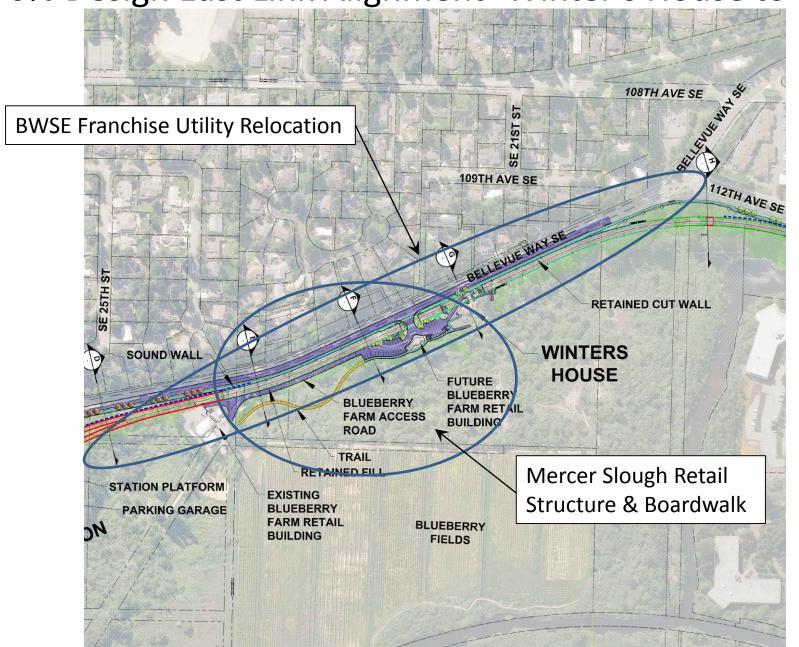


Coordination of Projects

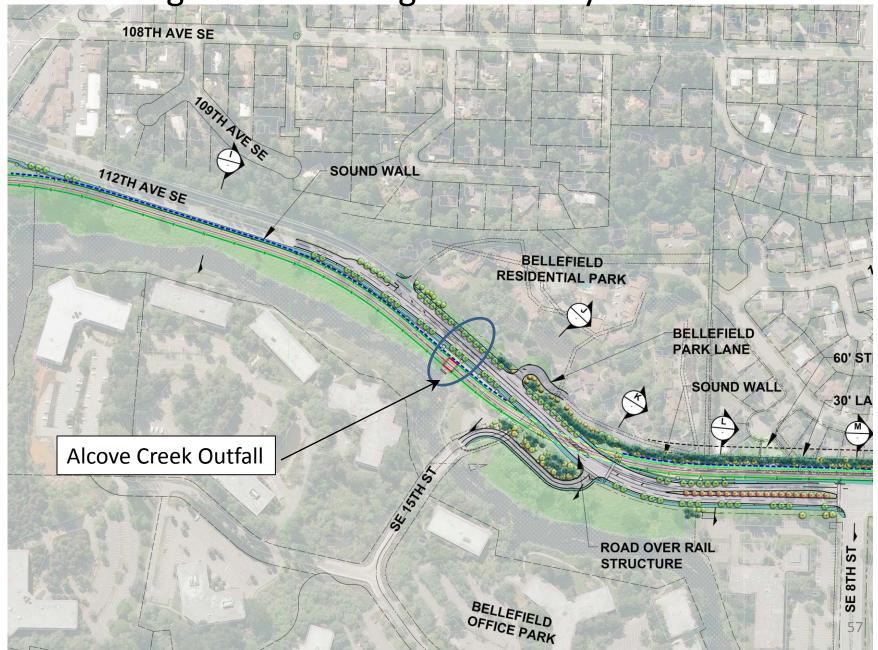
90% Design East Link Alignment – South Bellevue



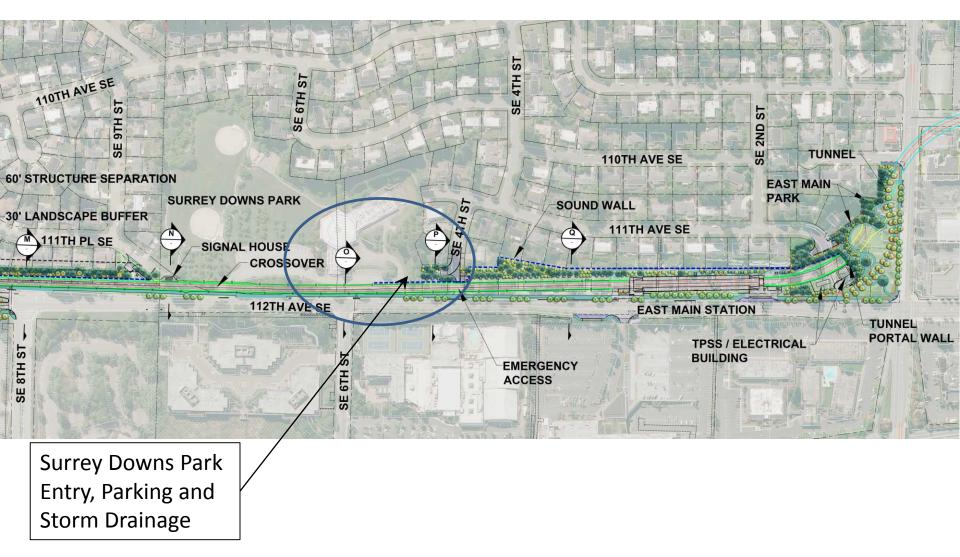
90% Design East Link Alignment -Winter's House to Wye



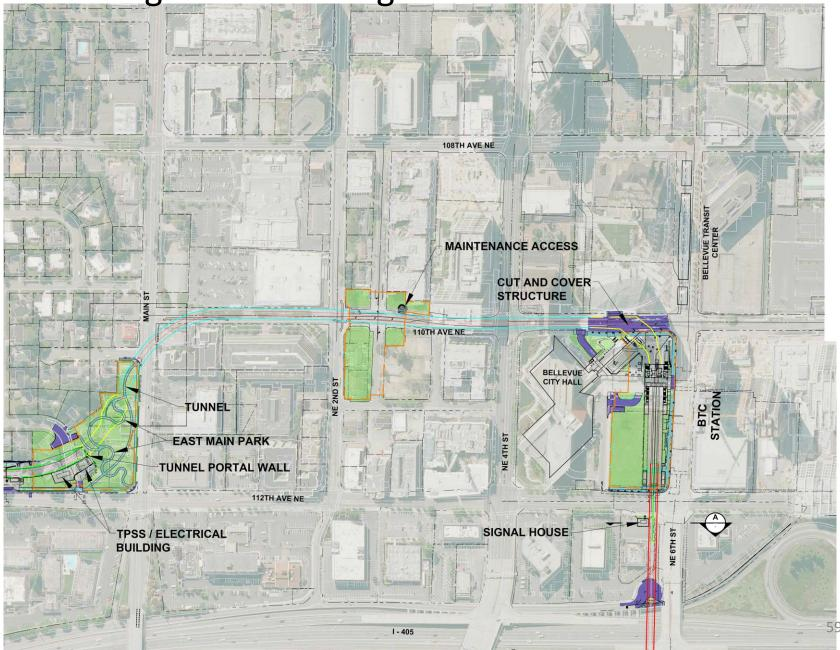
90% Design East Link Alignment –Wye to SE 8th Street



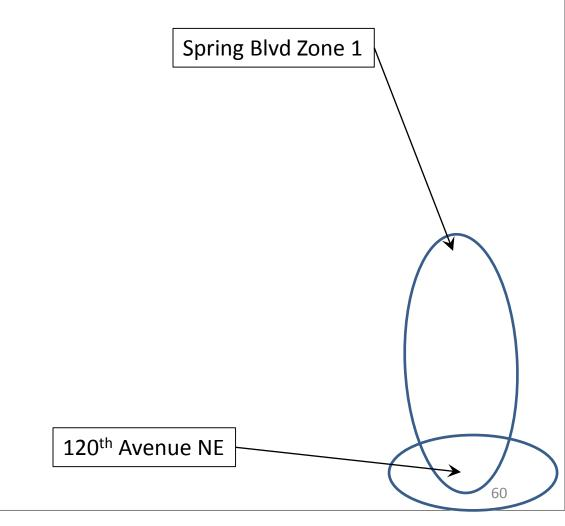
90% Design East Link Alignment SE 8th Street to Main Street



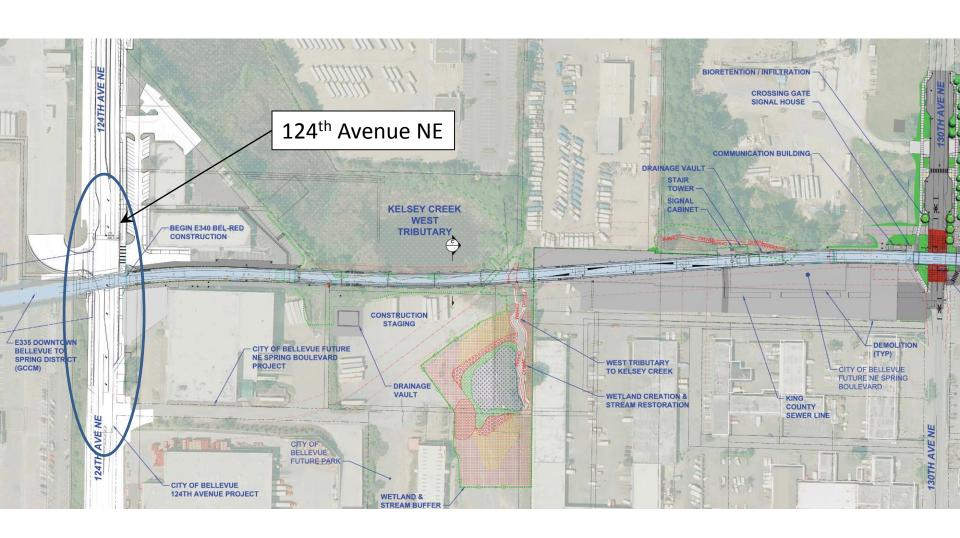
60% Design East Link Alignment – Downtown to I-405



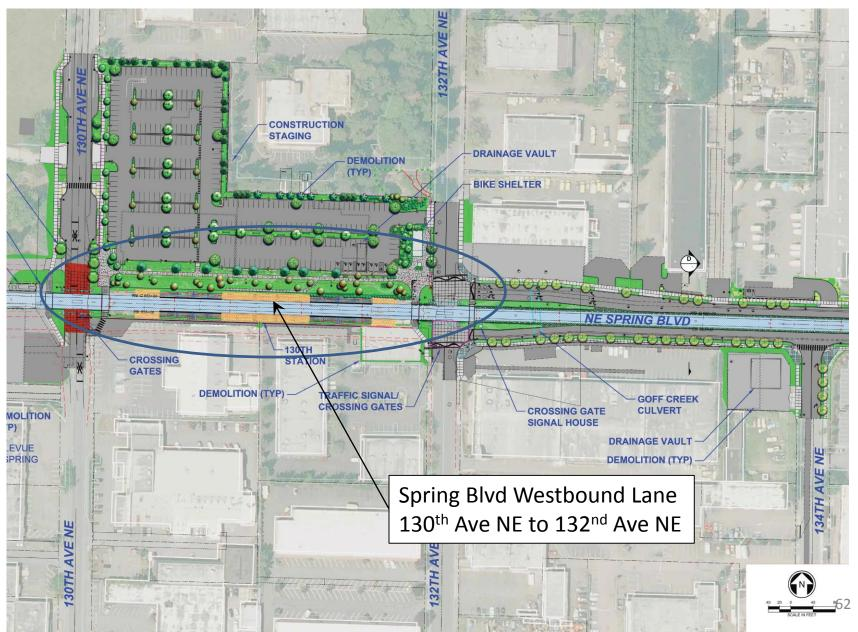
60% Design East Link Alignment I-405 to 120th Avenue NE



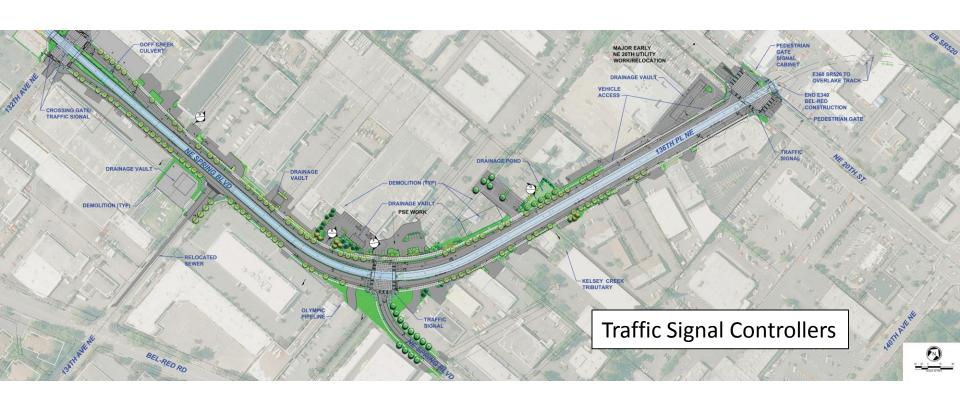
90 % Design East Link Alignment 124th Ave NE to 130th Ave SE



90% Design East Link Alignment 130th Ave NE to 134th Ave SE



90% Design East Link Alignment 134th Avenue NE to NE 20th Street



Next Steps

April

MOU Amendment